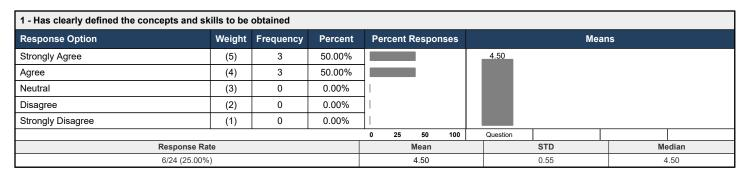
Course: EAES210_01SP24: EAES210_01SP24 INTRO TO GIS&REMOTE SENSING

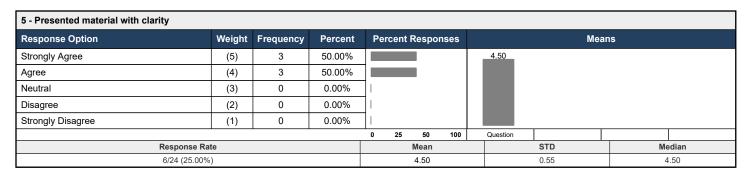


2 - Has clearly stated course requirements									
Response Option	Weight	Frequency	Percent	Percent Responses		Mea	ins		
Strongly Agree	(5)	5	83.33%		4.83				
Agree	(4)	1	16.67%						
Neutral	(3)	0	0.00%						
Disagree	(2)	0	0.00%	1					
Strongly Disagree	(1)	0	0.00%	1					
				0 25 50 100	Question				
Response F		Mean	STD		Median				
6/24 (25.00		4.83	0.41		5.00				

3 - Has met and completed objectives										
Response Option	Weight	Frequency	Percent	Percent Responses	es Means					
Strongly Agree	(5)	4	66.67%		4.67					
Agree	(4)	2	33.33%							
Neutral	(3)	0	0.00%	1						
Disagree	(2)	0	0.00%	1						
Strongly Disagree	(1)	0	0.00%	1						
				0 25 50 100	Question					
Response Rate				Mean	STD	Median				
6/24 (25.00%)				4.67	0.52	5.00				

4 - Was well prepared and organized for each class											
Response Option	Weight	Frequency	Percent	Perce	ent Re	spons	ses		Mea	ns	
Strongly Agree	(5)	4	66.67%					4.67			
Agree	(4)	2	33.33%								
Neutral	(3)	0	0.00%	1							
Disagree	(2)	0	0.00%	1							
Strongly Disagree	(1)	0	0.00%	1							
	•			0 :	25	50	100	Question			
Response Rate					Me	ean			STD	Me	dian
6/24 (25.00%)					4.67				0.52	5	.00

Course: EAES210_01SP24: EAES210_01SP24 INTRO TO GIS&REMOTE SENSING



6 - Presented the subject matter in an interesting and meaningful way so as to motivate and stimulate student interest											
Response Option	Weight	Frequency	Percent	Percent	Respon	ises	Means				
Strongly Agree	(5)	4	66.67%				4.67				
Agree	(4)	2	33.33%								
Neutral	(3)	0	0.00%]							
Disagree	(2)	0	0.00%]							
Strongly Disagree	(1)	0	0.00%]							
				0 25	50	100	Question				
Response R		Mean			STD		Median				
6/24 (25.009		4.67			0.52		5.00				

7 - Cared about students' success and learning										
Response Option	Weight	Frequency	Percent	Percent Responses	Means					
Strongly Agree	(5)	4	66.67%		4.67					
Agree	(4)	2	33.33%							
Neutral	(3)	0	0.00%							
Disagree	(2)	0	0.00%							
Strongly Disagree	(1)	0	0.00%	1						
				0 25 50 100	Question					
Response Rate				Mean	STD	Median				
6/24 (25.00%)				4.67	0.52	5.00				

8 - Was available for consultation beyond class time and office hours											
Response Option Weight Frequency Percent Percent Responses Means											
Strongly Agree	(5)	4	66.67%					4.67			
Agree	(4)	2	33.33%								
Neutral	(3)	0	0.00%								
Disagree	(2)	0	0.00%								
Strongly Disagree	(1)	0	0.00%	1							
				0	25	50	100	Question			
Response Ra		Mean				STD		Median			
6/24 (25.00%)					4.67 0.5			0.52		5.00	

Course: EAES210_01SP24: EAES210_01SP24 INTRO TO GIS&REMOTE SENSING

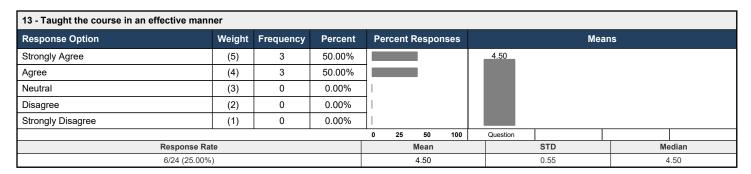
9 - Readily and thoroughly answered questions										
Response Option	Weight	Frequency	Percent	Percent Responses	Means					
Strongly Agree	(5)	4	66.67%		4.67					
Agree	(4)	2	33.33%							
Neutral	(3)	0	0.00%	1						
Disagree	(2)	0	0.00%	1						
Strongly Disagree	(1)	0	0.00%	1						
				0 25 50 100	Question					
Resp		Mean	STD		Median					
6/24		4.67	0.52		5.00					

10 - Was an effective communicator in the classroom										
Response Option	Weight	Frequency	Percent	Percent Responses	Means					
Strongly Agree	(5)	4	66.67%			4.67				
Agree	(4)	2	33.33%		Ш					
Neutral	(3)	0	0.00%	1	Ш					
Disagree	(2)	0	0.00%	1	Ш					
Strongly Disagree	(1)	0	0.00%	1						
				0 25 50 100		Question				
Re		Mean			STD	Me	edian			
6.	4.67	0.52		5.00						

11 - Encouraged student participation										
Response Option	Weight	Frequency	Percent	Percent Responses	Means					
Strongly Agree	(5)	5	83.33%		4.83					
Agree	(4)	1	16.67%							
Neutral	(3)	0	0.00%	1						
Disagree	(2)	0	0.00%	1						
Strongly Disagree	(1)	0	0.00%	1						
				0 25 50 100	Question					
Response Ra			Mean	STD	Median					
6/24 (25.00%)				4.83	0.41	5.00				

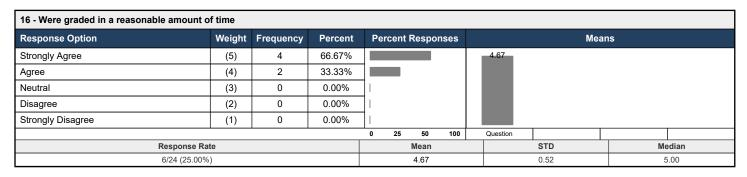
12 - Graded objectively											
Response Option	Weight	Frequency	Percent	Perce	ent Re	espon	ses		Mea	ns	
Strongly Agree	(5)	3	50.00%					4.50			
Agree	(4)	3	50.00%								
Neutral	(3)	0	0.00%	1							
Disagree	(2)	0	0.00%	1							
Strongly Disagree	(1)	0	0.00%	1							
	'			0 :	25	50	100	Question			
Response Rate					Mean			STD		Median	
6/24 (25.00%)					4.50				0.55	4	.50

Course: EAES210_01SP24: EAES210_01SP24 INTRO TO GIS&REMOTE SENSING



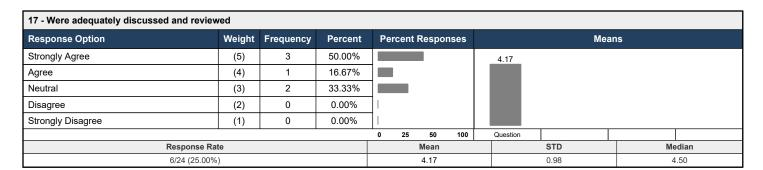
14 - Provided a learning experience										
Response Option	Weight	Frequency	Percent	Percent Responses		Mea	ns			
Strongly Agree	(5)	3	50.00%		4.50					
Agree	(4)	3	50.00%							
Neutral	(3)	0	0.00%	1						
Disagree	(2)	0	0.00%	1						
Strongly Disagree	(1)	0	0.00%	1						
	·			0 25 50 100	Question	ı				
Res		Mean		STD	Median					
6/2		4.50		0.55	4.50					

15 - Were reasonable in terms of course and level										
Response Option	Weight	Frequency	Percent	Percent Responses	Means					
Strongly Agree	(5)	3	50.00%		4.33					
Agree	(4)	2	33.33%		_					
Neutral	(3)	1	16.67%		_					
Disagree	(2)	0	0.00%		_					
Strongly Disagree	(1)	0	0.00%	1						
				0 25 50 100	Question					
Response Ra	te			Mean	STD	Median				
6/24 (25.00%			4.33	0.82	4.50					



Course: EAES210_01SP24: EAES210_01SP24 INTRO TO GIS&REMOTE SENSING

Instructor: Charles Knoble *
Response Rate: 6/24 (25.00 %)





- The time where we did class activities was a lot of fun and provided a good way to understand the material being taught. Labs also were fun in this case.
- I appreciated the opportunity to learn more about the GIS software and the labs helped a lot to grasp basic concepts. I enjoyed the exercises and demonstrations that were used in class to learn GIS concepts like joins and the ways that maps are inaccurate.
- Everything about this course was my favorite, this prof was the best, i loved every information we took and learned about sport here.
- I enjoyed CJ's enthusiasm for the subject and energy when teaching.

19 - What can the instructor do to improve the course? Response Rate 4/24 (16.67%)

- Providing a study guide/class review day or at least a more effective way to study for the midterm besides looking over all the homework up until that point.
- In my opinion, the homework we worked on during the semester was not terribly relevant to the practical work (labs, the final project). I think that homework should be weighed less in the final grade and the project should be weighed slightly more in the final grade.
- Nothing everything is perfect
- I would have liked more opportunities to practice with the software in class, practice problems to prepare for the exams, and just overall more hands-on instruction.

20 - Do you have general comments about this course? Response Rate 4/24 (16.67%)

- Overall, this was a wonderful class and opened up my interest in GIS programs and uses. I would highly recommend this class to those who aren't sure about what elective to take for their major.
- N/A
- No love it
- CJ was a great professor